

- **3** Cracks in the earth's crust where earthquakes occur.
- 5 The second of three safety actions you should take when an earthquake occurs.
- 8 Scale used to measure the strength of an earthquake.
- **12** The final of the three safety actions you should take when an earthquake occurs.
- **13** Before an earthquake, learn about what happens and how to be prepared if one occurs.

DOWN

1 Although they may look harmless, you should never go near or touch these when they fall after an earthquake.

West Coast


- 2 Area of the country where earthquakes are most likely to occur.
- 4 Large destructive wave caused by an earthquake in the ocean.
- 6 Small earthquakes that follow the first earthquake.
- 7 Notice given when a tsunami had not yet been verified, but could exist and may be as little as an hour away.
- **9** Notice given when a tsunami may be close to your area. Usually includes predicted arrival times and expected arrival areas.
- **10** The area closest to where the earthquake occurs.
- **11** The first of the three safety actions you should take when an earthquake occurs.







www.disasterhero.com

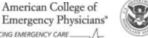




- Cracks in the earth's crust where earthquakes 3 occur.
- 5 The second of three safety actions you should take when an earthquake occurs.
- 8 Scale used to measure the strength of an earthquake.
- 12 The final of the three safety actions you should take when an earthquake occurs.
- 13 Before an earthquake, learn about what happens and how to be prepared if one occurs.

DOWN

- Although they may look harmless, you should never go near or 1 touch these when they fall after an earthquake.
- 2 Area of the country where earthquakes are most likely to occur.
- Large destructive wave caused by an earthquake in the ocean. 4
- 6 Small earthquakes that follow the first earthquake.
- 7 Notice given when a tsunami had not yet been verified but could exist and may be as little as an hour away.
- 9 Notice given when a tsunami may be close to your area. Usually includes predicted arrival times and expected arrival areas.
- 10 The area closest to where the earthquake occurs.
- 11 The first of the three safety actions you should take when an earthquake occurs.





TECTONIC'S TOOLS

aftershock

epicenter

power lines **Richter Scale**

West Coast

tsunami warning tsunami watch

tsunamis

cover drop

faults hold on

be informed

Emergency Physicians* ADVANCING EMERGENCY CARE ____









	<u> </u>								
	[
	l								
	[
					r				
							<u> </u>	l	

DR. DELUGE'S HINTS

battery powered radio drinking water emergency plan evacuation box flash flood flood warning flood warch heavy rain snow melting swim thunderstorm

ACROSS

- 2 A loud indicator of possible flooding.
- **3** Occurs when a river, stream, or lake overflow its banks rapidly, often without warning.
- 6 Take this with you if you have to leave your house in an emergency.
- **10** Directions specific to you and your family that you follow when a flood or other emergency occurs.
- **11** Do this in a pool, not in flood waters.

- 1 Listen to this for news and directions when the power goes out.
- 4 Only use bottles for this, never flood water.
- 5 Issued to alert you when flooding is about to happen or had already occurred.
- 7 Can be a cause of flooding.
- 8 Can be a cause of flooding when a cold areas, such as mountains, warm up quickly.
- **9** Issued to alert you that conditions are favorable for flooding.





В





D																
А												_				
Т	Н	U	Ν	D	Е	R	S	Т	0	R	М					
Т													_			
E			F	L	А	S	Н	F	L	0	0	D			_	
R												R		F		
Υ												I		L		
Ρ			Ε	۷	А	С	U	А	Т	Ι	0	Ν	В	0	Х	
0			_				_				_	К		0		
W		Н				S				F		I		D		
E	Μ	E	R	G	E	Ν	С	Y	Ρ	L	А	Ν		w		
R		А				0			_	0		G		А		
E		۷			S	W	Ι	М		0		w		R		
D		Y				М				D		А		Ν		
R		R				Е				w		Т		Ι		
А		А				L				А		Е		Ν		
D		Ι				Т				Т		R		G		
I		Ν				Ι				С						
0						Ν				Н						
						G										

CEES

DR. DELUGE'S HINTS

battery powered radio drinking water emergency plan evacuation box flash flood flood warning flood watch Heavy rain snow melting swim thunderstorm

ACROSS

- 2 A loud indicator of possible flooding.
- **3** Occurs when a river, stream, or lake overflow its banks rapidly, often without warning.
- 6 Take this with you if you have to leave your house in an emergency.
- **10** Directions specific to you and your family that you follow when a flood or other emergency occurs.
- **11** Do this in a pool, not in flood waters.

- 1 Listen to this for news and directions when the power goes out.
- 4 Only use bottles for this, never flood water.
- 5 Issued to alert you when flooding is about to happen or had already occurred.
- 7 Can be a cause of flooding.
- 8 Can be a cause of flooding when a cold areas, such as mountains, warm up quickly.
- **9** Issued to alert you that conditions are favorable for flooding.














- 1 Issued to alert an area of the possibility of a hurricane developing within 36 hours.
- 4 Leaving your current structure to seek safety elsewhere.
- 7 Month hurricane season ends.
- 8 Listen to this to obtain accurate information and directions when the power goes out.
- **10** Document that outlines what your family will do in response to a hurricane.
- 11 Issued to alert an area when sustained winds of at least 74 mph are expected within 24 hours.

12 Month hurricane season starts.

DOWN

- 2 Take this with you whenever you leave your home in an emergency
- **3** Take cover in your current structure.
- 5 The rapid rise of ocean water levels.
- 6 The calm center of a hurricane.
- **9** A hurricane that occurs in the Pacific Ocean.




American College of Emergency Physicians[®]











- 1 Issued to alert an area of the possibility of a hurricane developing within 36 hours.
- 4 Leaving your current structure to seek safety elsewhere.
- 7 Month hurricane season ends.
- 8 Listen to this to obtain accurate information and directions when the power goes out.
- **10** Document that outlines your family's response to a hurricane.
- 11 Issued to alert an area when sustained winds of at least 74 mph are expected within 24 hours.
- 12 Month hurricane season starts.

DOWN

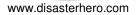
- 2 Take this with you whenever you leave your home in an emergency
- **3** Take cover in your current structure.
- 5 The rapid rise of ocean water levels.
- 6 The calm center of a hurricane.
- **9** A hurricane that occurs in the Pacific Ocean.






American College of Emergency Physicians*











- 1 This sound is often used to describe the sound of a tornado.
- 4 Keep these closed in your home when a tornado occurs.
- 5 Made up of Texas, Oklahoma, and Kansas, this is the nickname for the area where tornadoes are most likely to occur.
- 8 Issues to alert you of the possibility of a tornado developing in your area.
- **11** A siren system used to alert you of approaching bad weather.
- 12 Common color of the sky when a tornado occurs.

- **2** Use this to listen for news about the weather and for instructions on what to do.
- **3** Issued to alert you that a tornado has been sighted in your area.
- 6 Violent wind storms with a twisting, funnelshaped cloud extending from a thunderstorm to the ground.
- 7 Last month of tornado season.
- 9 First month of tornado season.
- **10** Do not try to outrun a tornado, especially riding this vehicle.








www.disasterhero.com







ACROSS

- 1 This sound is often used to describe the sound of a tornado.
- 4 Keep these closed in your home when a tornado occurs.
- 5 Made up of Texas, Oklahoma, and Kansas, this is the nickname for the area where tornadoes most likely occur.
- 8 Issues to alert you of the possibility of a tornado developing in your area.
- **11** A siren system used to alert you of approaching bad weather.
- 12 Common color of the sky when a tornado occurs.

- **2** Used this to listen for news about the weather and for instructions on what to do before, during, and after a tornado.
- **3** Issued to alert you that a tornado has been sighted in your area.
- 6 Violent wind storms with a twisting, funnelshaped cloud extending from a thunderstorm to the ground.
- 7 Last month of tornado season.
- 9 First month of tornado season.
- 10 Do not try to outrun a tornado, especially using



